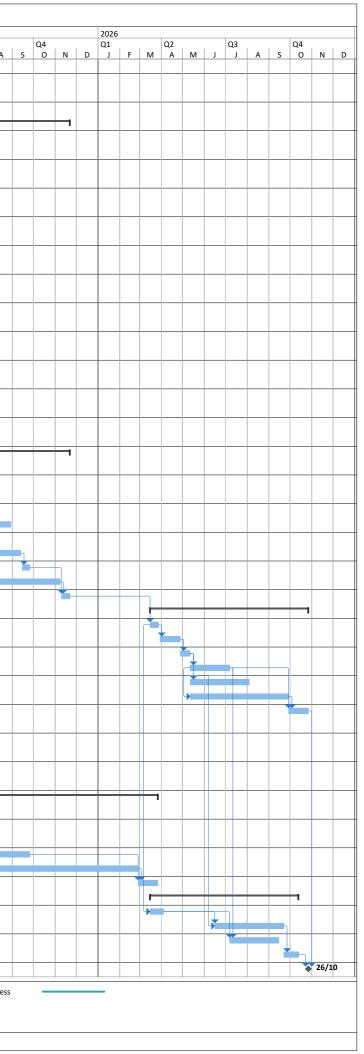
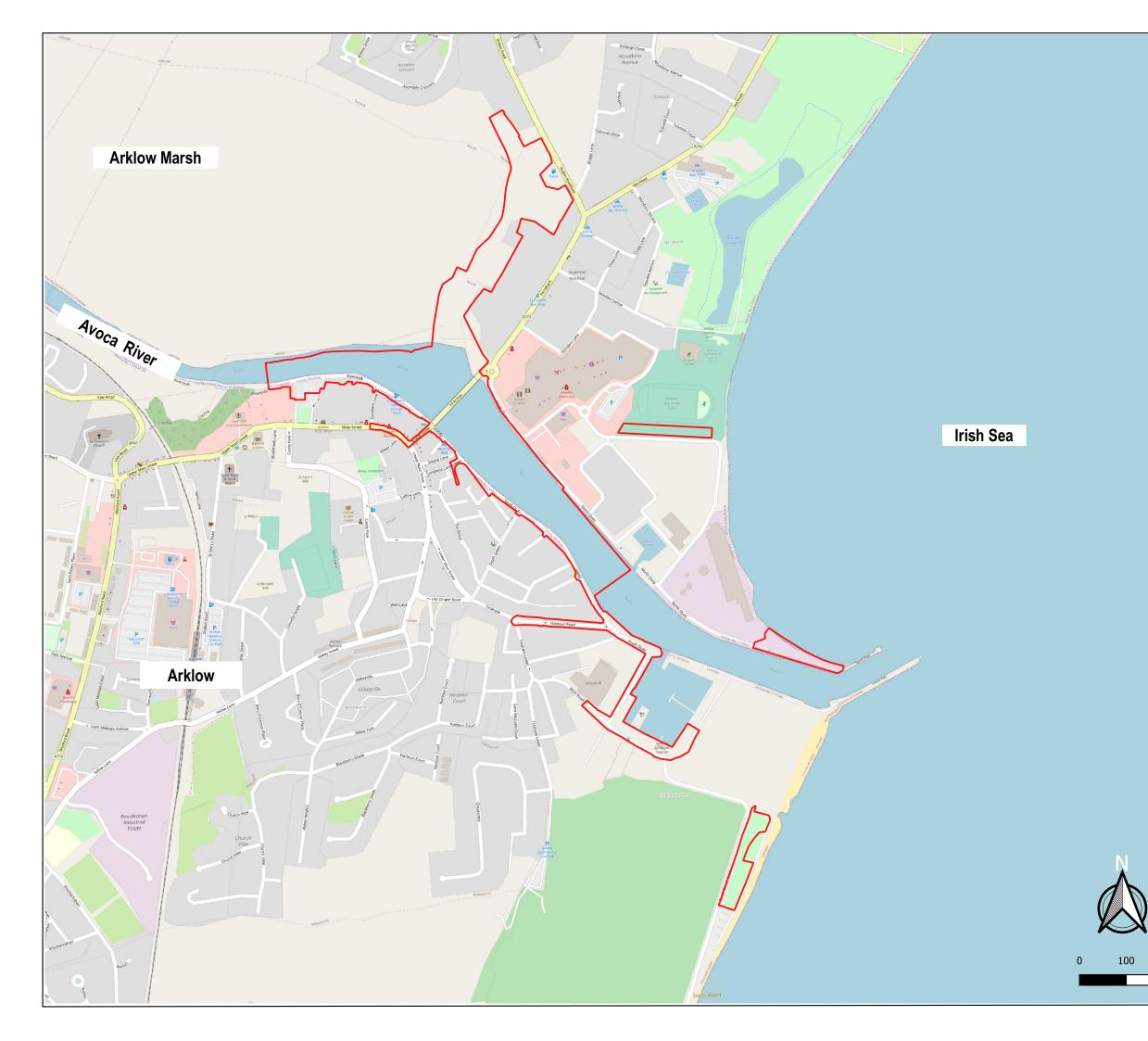

## Appendix 5.2

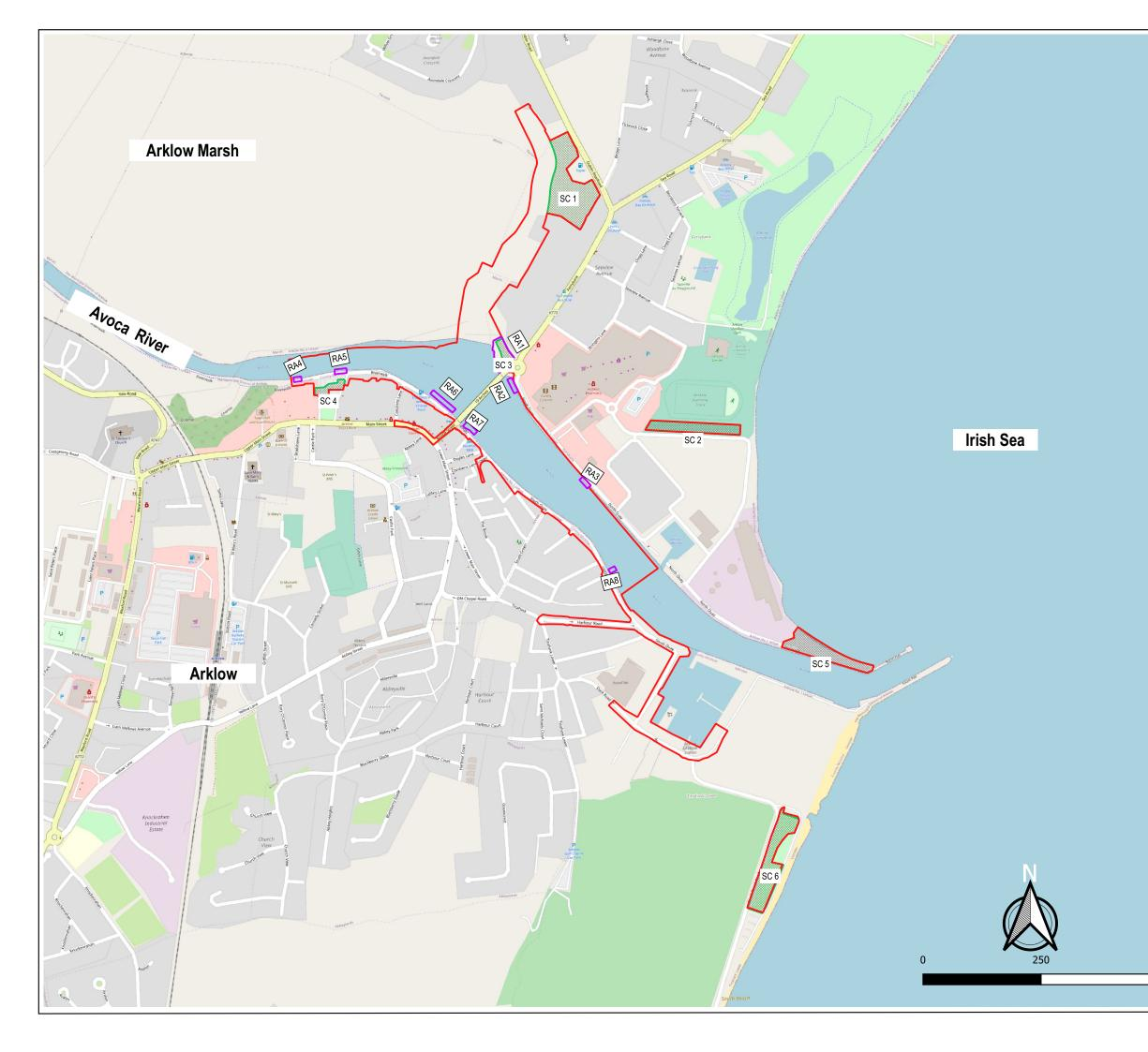
# Figures for Chapter 5


ID	Task Name								2022							ingure :	J.T -	.1 - Sequence of Work Packages																		
U.	Task Name	Q2	$ \begin{array}{c c c c c c c c c c c c c c c c c c c $														Q3 M J J A																			
1	Enabling Works	A	M	JJ	A	S	0 N		J	FI	MA	M	J	J	A	S O	N	D	J	FN	MA	M	J	J	A	S	0	N		1	FN	<u>/ A</u>	M_			A
2	Underwater Archaeology Resolution					n I																														
3	Diversions of Electricity Cables in Marsh																																			
4	Archaeology Resolution in Marsh																																			
5	Work Package 1 - Arklow Bridge		_																									_					_			
6	Bridge Underpinning (Phase 1-south side)																																			
7	Mobilisation		_		_			_				_					_				_	_					_		$\rightarrow$	_				++		
8 9	Grouting from road level Temporary works in river	_										1																								
10	Grouting from riverbed level							_		_											_						-		$\rightarrow$					++		
11	Underpinning from riverbed level	_																																		
12	Alternative Underpinning - Piling from road level																													-						
13	Scour Protection															<b>-</b>																				
14	Remove temporary works from river															<b>*</b>																				_
15	Superstructure Remedial Works													*			Ь																			
16	Demobilisation																<b>İ</b>																			
17	Bridge Underpinning (Phase 2 Centre)																										_									
18	Remobilisation																		ľ	1																
19	Grouting from road level		_									_								ſ									$ \rightarrow $							
20	Temporary works in river																																			
21	Grouting from riverbed level		_					_				_					-											$\rightarrow$	-+	_				+	$\rightarrow$	
22 23	Underpinning from riverbed level Alternative Underpinning - Piling from road level																																			
23	Scour Protection																										-		-+					++		
25	Remove temporary works from river																									+										
26	Superstructure Remedial Works																				-						h			-						
27	Demobilisation																													_						
28	Bridge Underpinning (Phase 3-north side)																												-	F		—		+		_
29	Remobilisation																													1	-					
30	Grouting from road level																														r -					
31	Temporary works in river																																			
32	Grouting from riverbed level																																		ካ	
33	Underpinning from riverbed level		_				_				_	_																	$\rightarrow$							
34	Alternative Underpinning - Piling from road level	_																													$\square$		-			
35	Scour Protection		_		_		_	_			_	_					_				_	_					_		-+	_			<u> </u>			
36 37	Remove temporary works from river Superstructure Remedial Works	_																																	+	
38	Demobilisation	_	_				_	_			_	_			_						_	_					_		-+	_	_			++		_
39	Work Package 2 - Dredging Works	_																																		
40	Mobilisation							-																					-+					++		
41	Preparation of material laydown areas	_																																		
42	Temporary Works in river																																			
43	River Dredging - Upstream of Arklow Bridge																																			
44	River Dredging - Downstream of Arklow Bridge																																			
45	Management of archaeologically tested material																																			
46	Demobilisation	_																																		
47	Work Package 3 - Debris & Gravel Traps											_																								
48	Mobilisation																																			
49	Debris Trap		_					_								_	-					_	$\left  - \right $				_	$\rightarrow$	-+					+		
50 51	Gravel Trap Demobilisation																																			
51	Work Package 4 - Flood Defences (South Bank)		_		_			_				_	+					$\left  \right $			_	-			_	_		<u> </u>	$\Rightarrow$		_	_	+	╞	<u> </u>	
53	Mobilisation	_																				+														
54	River Walk - Instream Works				-								+ +															<u> </u>	<u> </u>				<u>_</u>	++		
55	River Walk - Flood Defence Walls, Drainage, Public Realm																									+										
56	South Quay - Instream Works		-																														+			
57	South Quay & Docks - Flood Defence Walls, Drainage, Public	Rea																														_		<u> </u>	_	
58	Demobilisation																																			
59	Work Package 5 - Flood Defences (North Bank)																																			
60	Mobilisation								]									T					1		ſ		Γ							[		
61	Flood Defence Embankment & Drainage																					_												$\downarrow$		
62	Flood Defence Wall & Drainage																																			
63	Demobilisation	_	_					_			_		$\vdash$								_	_							-+					+		
64	Completion of Scheme																																			
Arklov	v FRS_ConstProg_rev9 Task	Su	ummary					Exter	nal Mile	stone	$\diamond$			Inact	ive Su	mmary	0			Ma	anual S	ummary	Rollup				Fin	ish-only	У		Э			Manu	ual Prog	ress
Byrne	Looby Split	n Pr	oject Su	mmary				Inacti	ive Task					Manu	ual Tas	sk	1			Ma	anual S	ummary	,	-			Dea	adline			+					
13/03	/2021 Milestone •	External Tasks						Inactive Milestone							Duration-only						art-only	,		C			Pro	ogress			_					
																			Page 1	1																
							Page 1												. 28C 1	-																





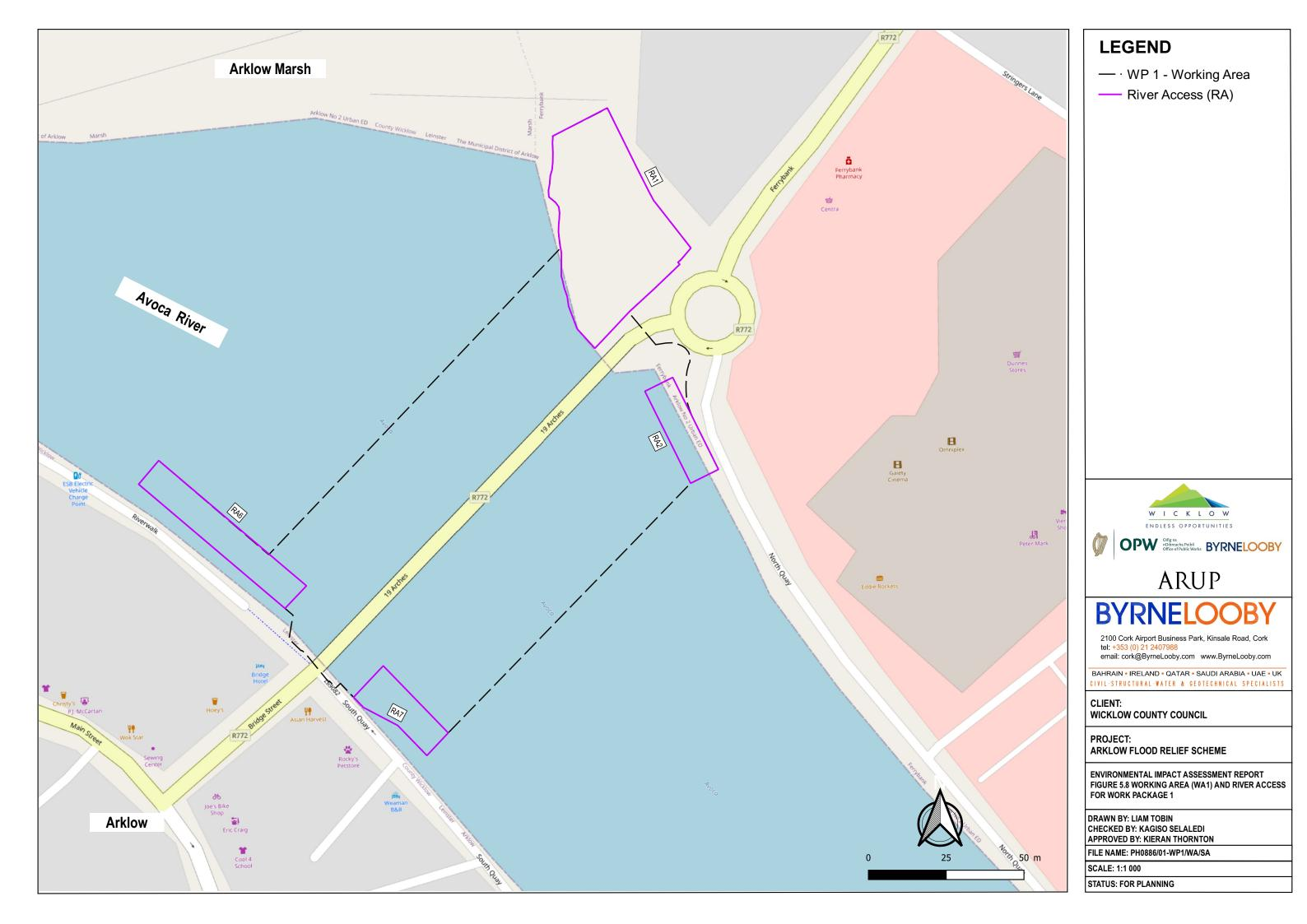


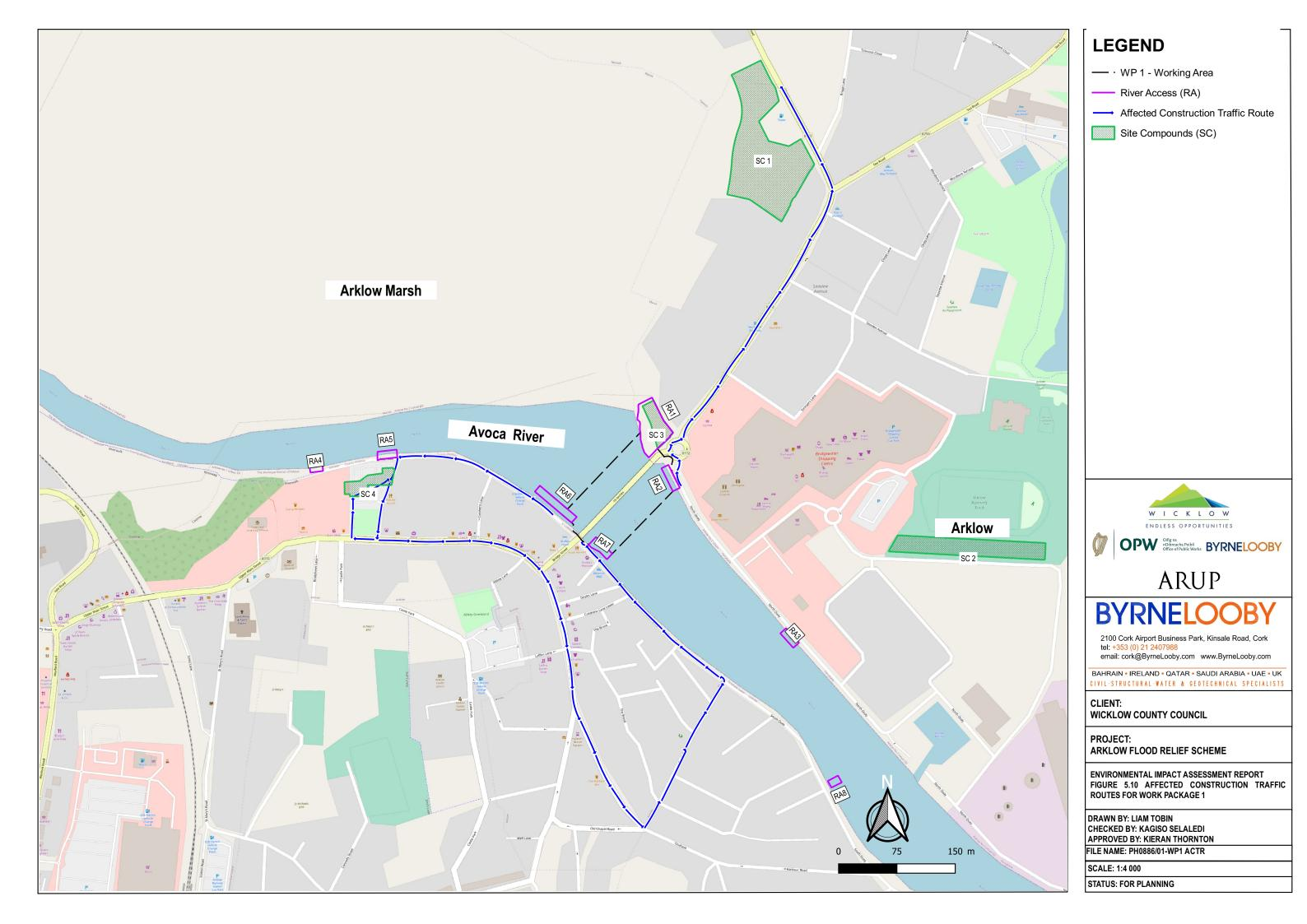


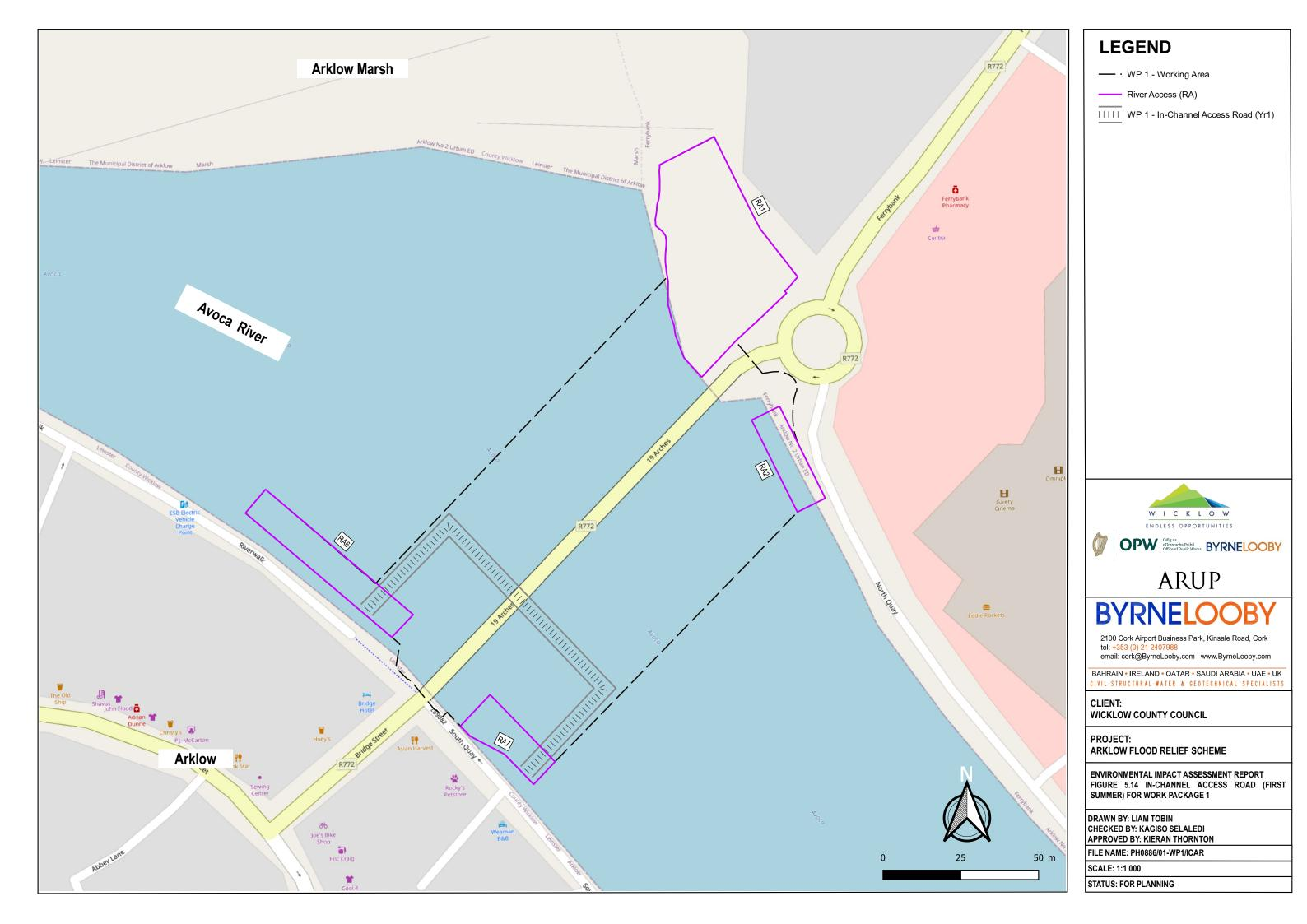


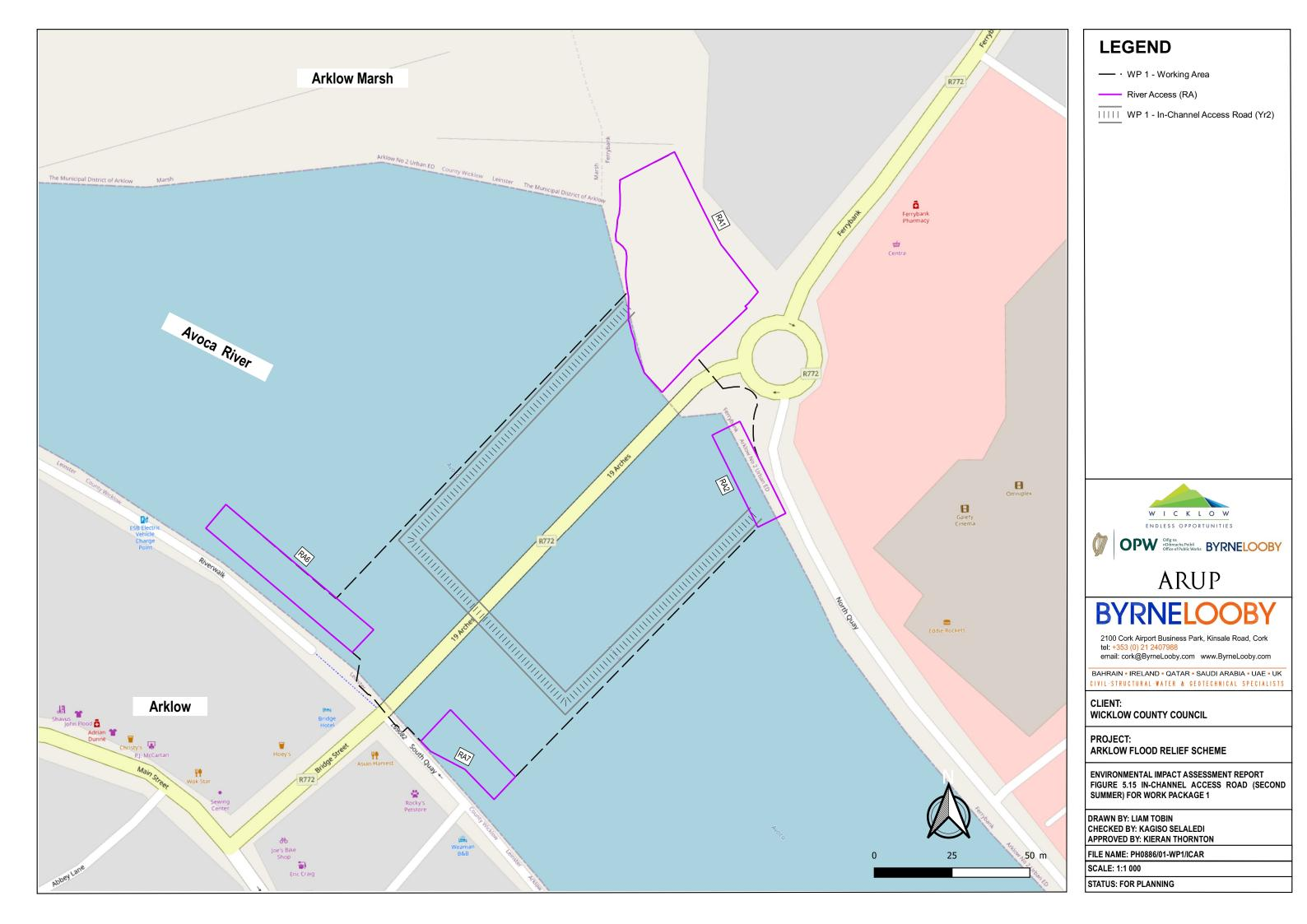
500 m

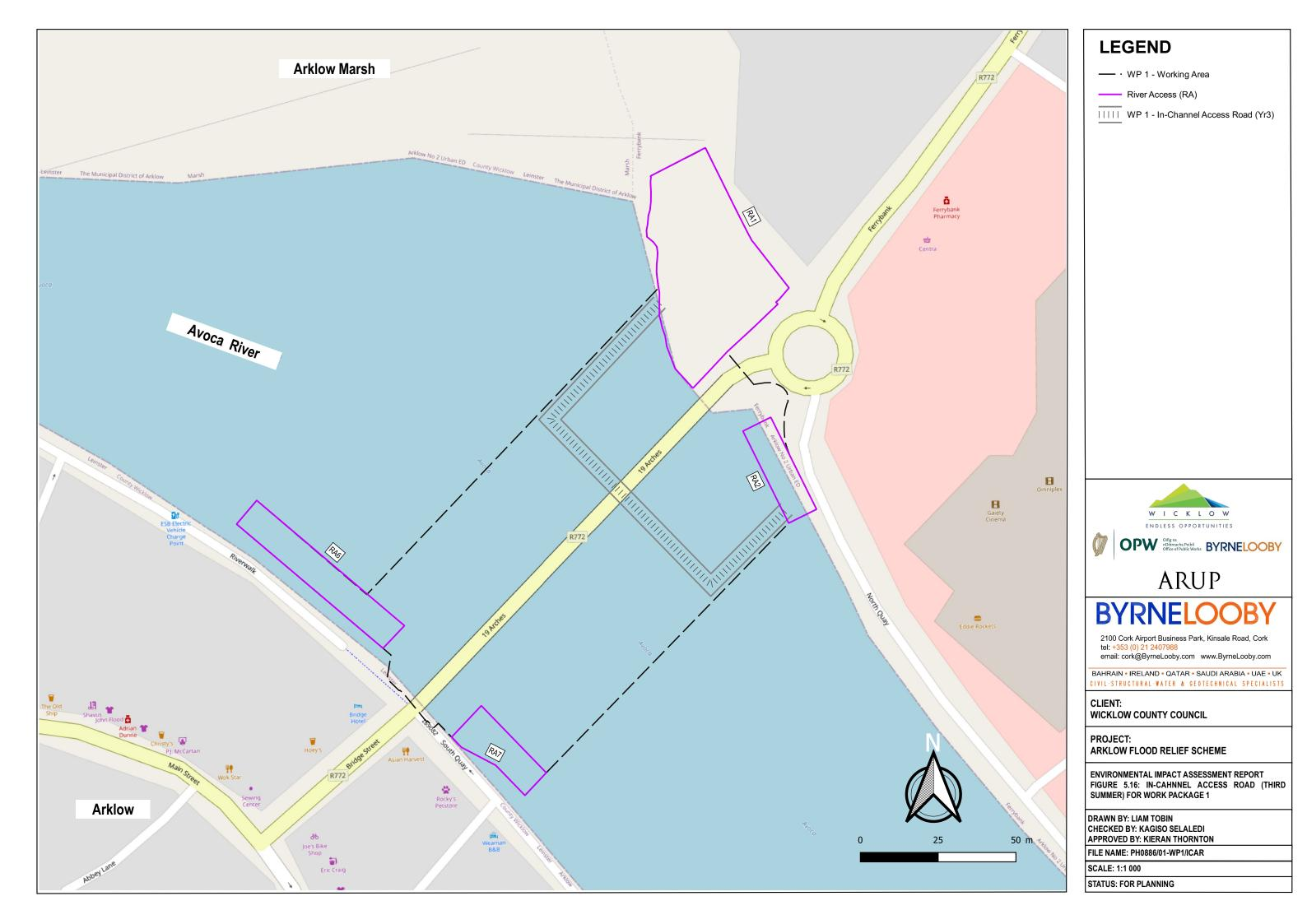
-

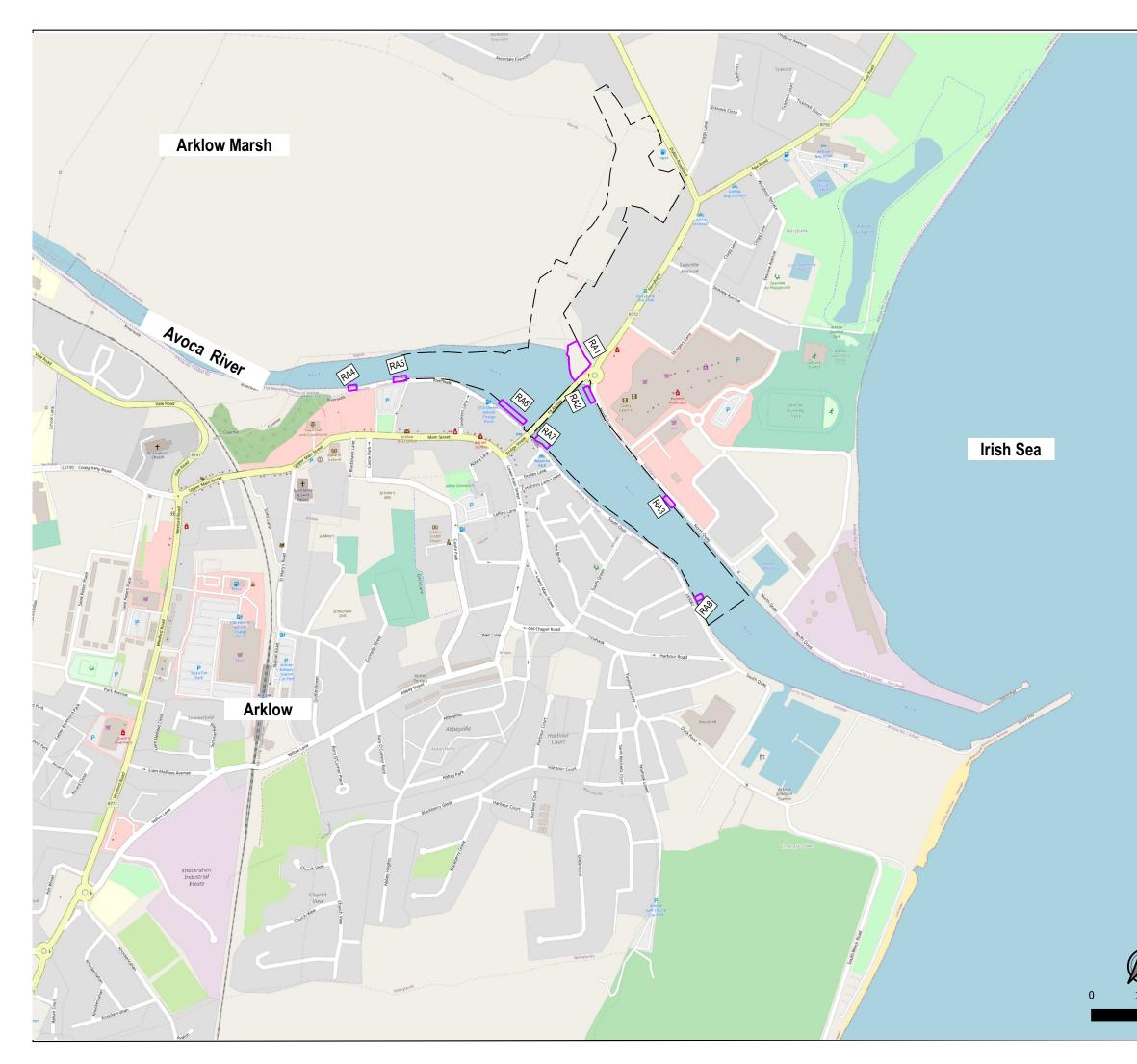







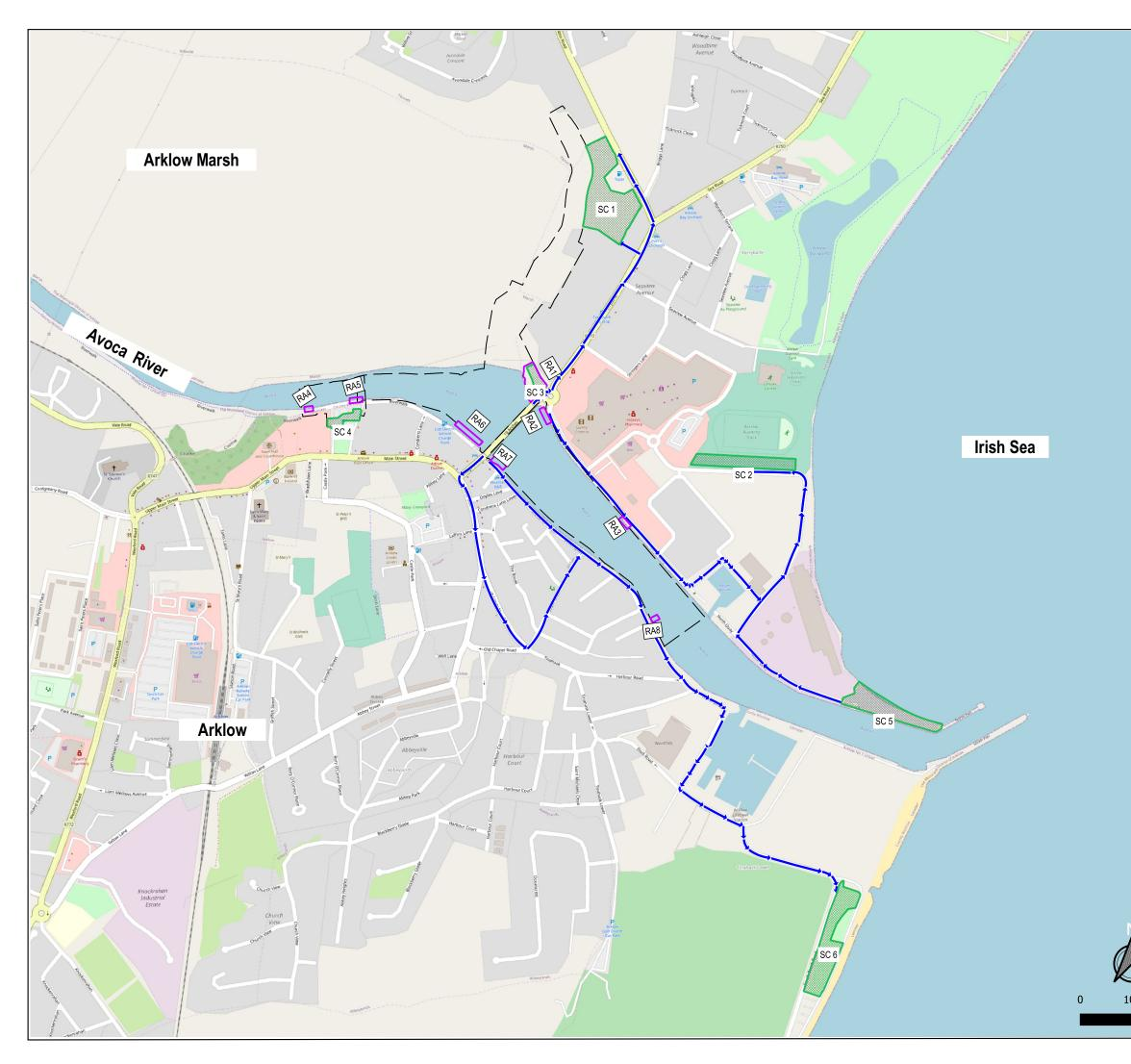





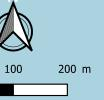


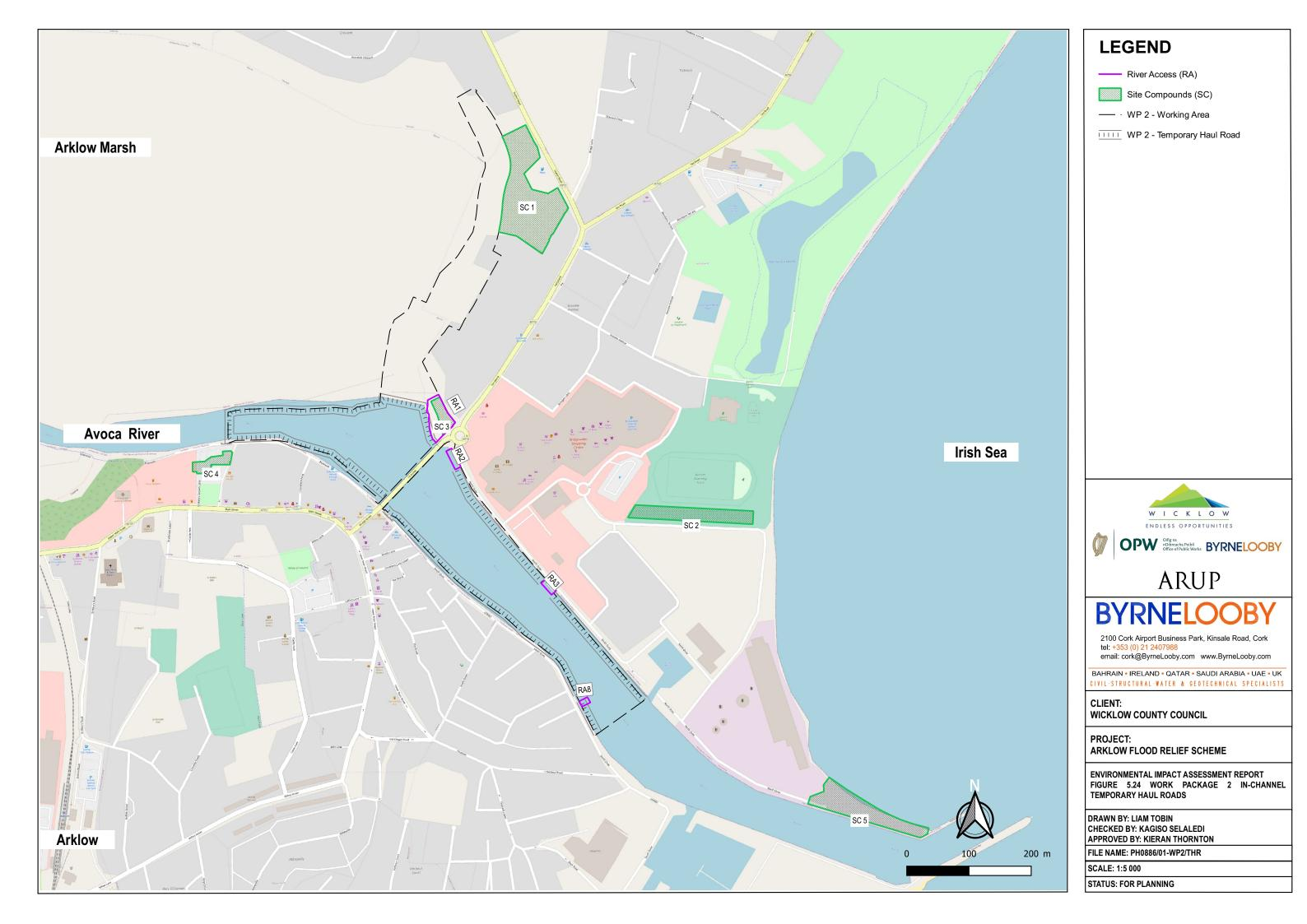


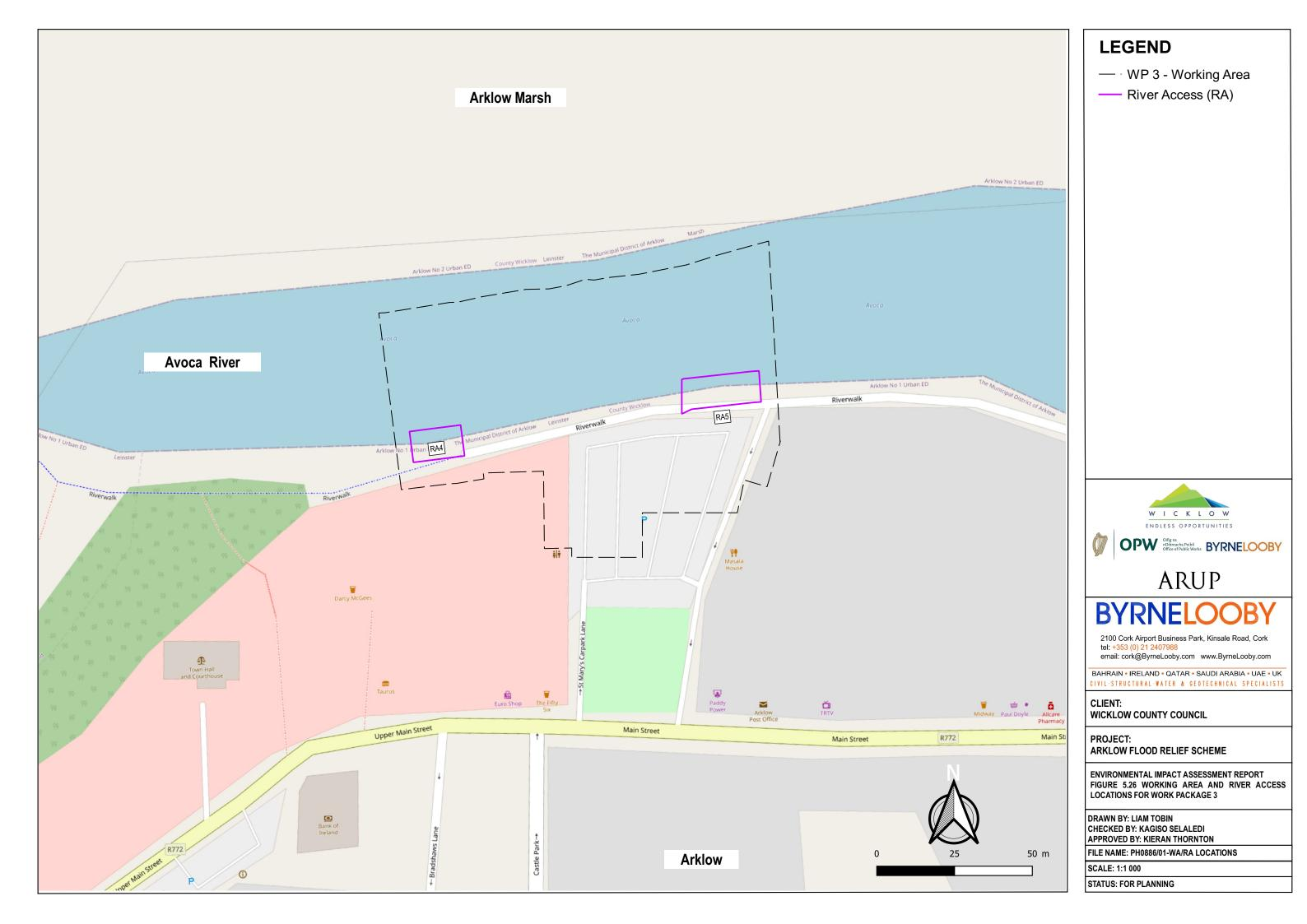
100 200 m

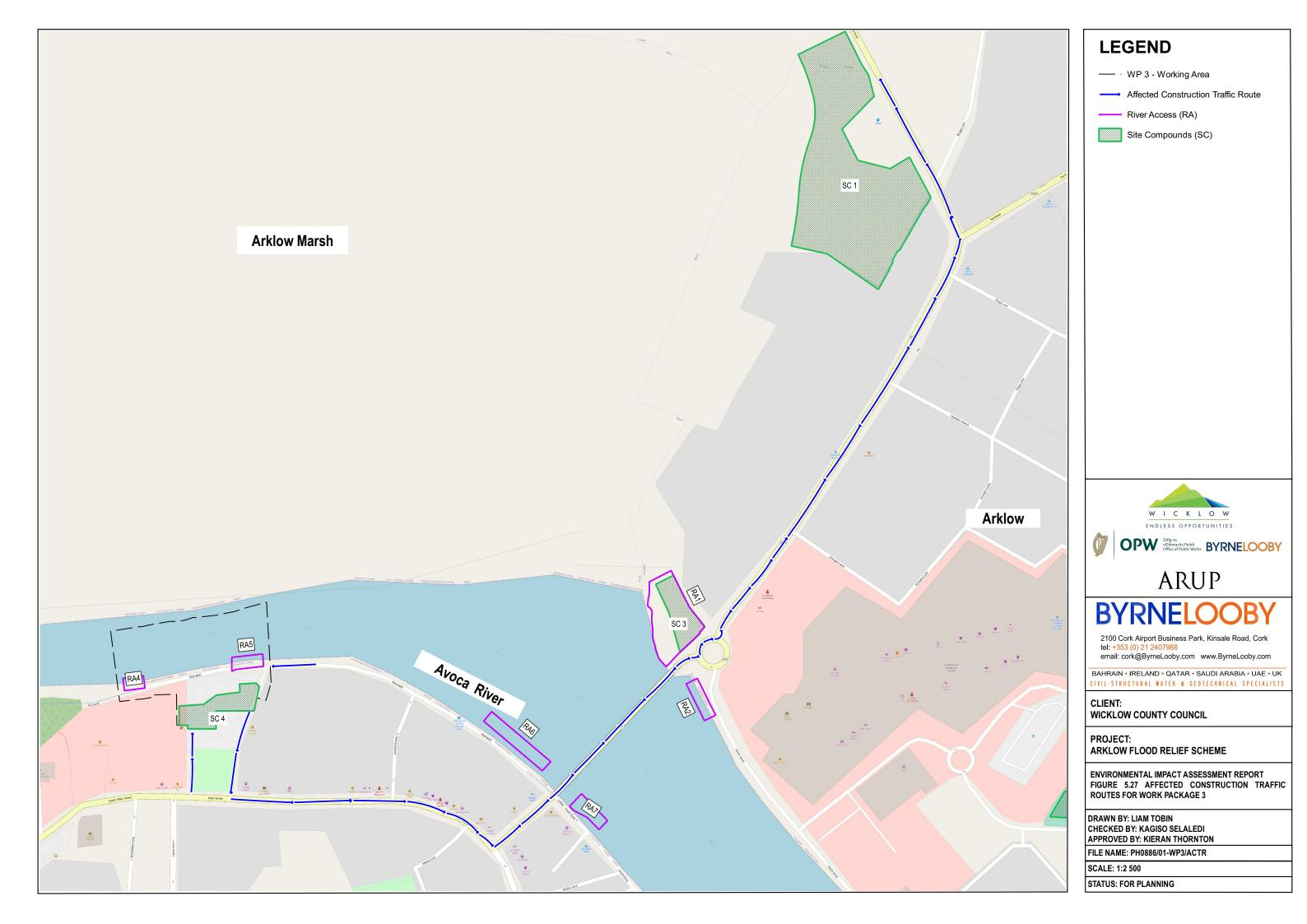


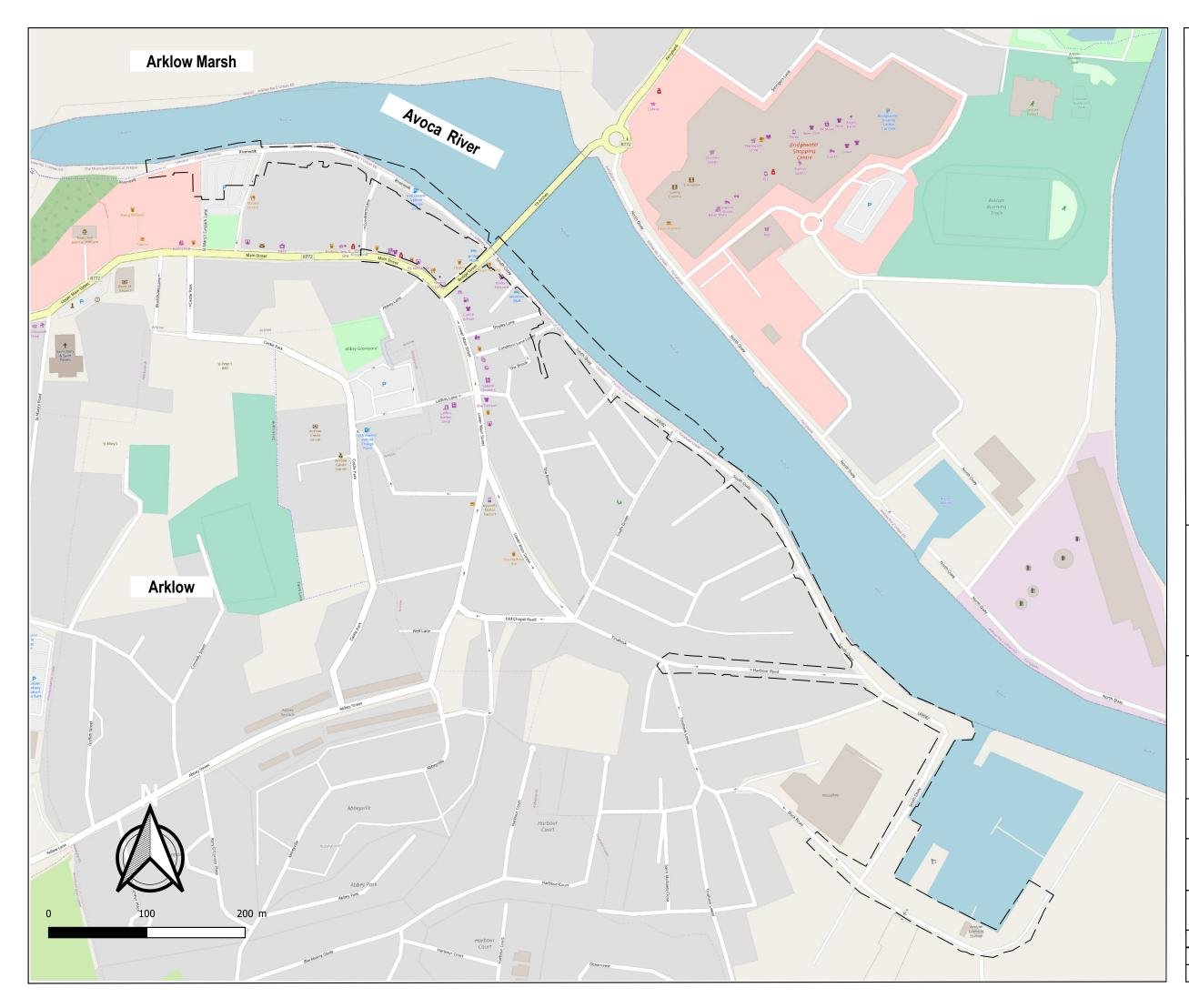












### LEGEND

#### — · WP 4 - Working Area



#### OFfice of Public Works BYRNELOOBY

# ARUP

BYRNELOOBY

2100 Cork Airport Business Park, Kinsale Road, Cork tel: +353 (0) 21 2407988 email: cork@ByrneLooby.com www.ByrneLooby.com

BAHRAIN • IRELAND • QATAR • SAUDI ARABIA • UAE • UK CIVIL • STRUCTURAL • WATER & GEOTECHNICAL SPECIALISTS

CLIENT: WICKLOW COUNTY COUNCIL

PROJECT: ARKLOW FLOOD RELIEF SCHEME

ENVIRONMENTAL IMPACT ASSESSMENT REPORT FIGURE 5.29 WORKING AREA FOR WORK PACKAGE 4

DRAWN BY: LIAM TOBIN CHECKED BY: KAGISO SELALEDI APPROVED BY: KIERAN THORNTON

FILE NAME: PH0886/01-WP4/WA/SC

SCALE: 1:3 500

STATUS: FOR PLANNING

